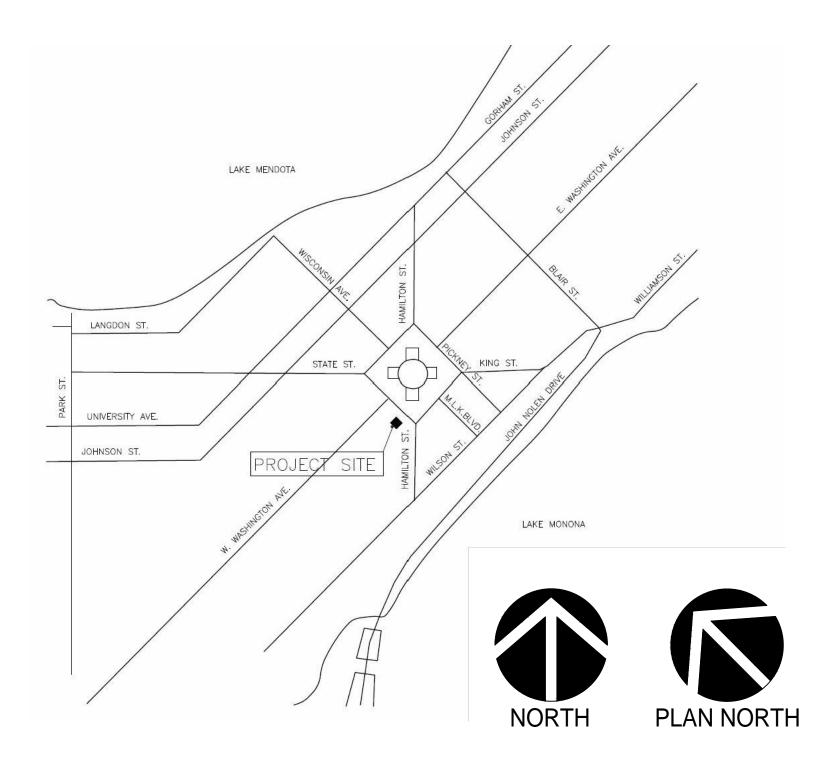
2018 RESTORATION CAPITOL SQUARE SOUTH PARKING RAMP DANE COUNTY, WI

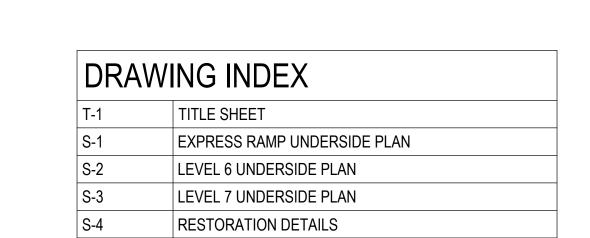
113 S. HENRY STREET MADISON, WI 53703

DANE COUNTY RFB # 318004 MARCH 6, 2018

PROJECT LOCATION







Professional Services, Inc.
Engineers • Surveyors • Planners

CREATE THE VISION TELL THE STORY

MADISON MILWAUKEE KENOSHA MAPPLETON WAUSAU

MADISON REGIONAL OFFICE

161 HORIZON DRIVE, SUITE 101

VERONA, WISCONSIN 53593

P. 608 848 5060

DANE COUNTY
PUBLIC WORKS

CLIENT ADDRESS

1919 ALLIANT ENERGY CENT. WAY MADISON, WI 53713

PROJECT:

2018 RESTORATION CAPITOL SQUARE SOUTH PARKING RAMP

PROJECT LOCATION:

113 S. HENRY STREET MADISON, WI 53703

#_	Date:	Description:
1	03-06-18	BID DOCUMENTS
2		
2 3 4 5		
4_		
5		
6		
7		
8		
9		
10		
11		
12		
13		
14		
15		

HEET TITLE:

SHEET TITLE:

Approved:

TITLE SHEET

HEET NUMBE

T-1

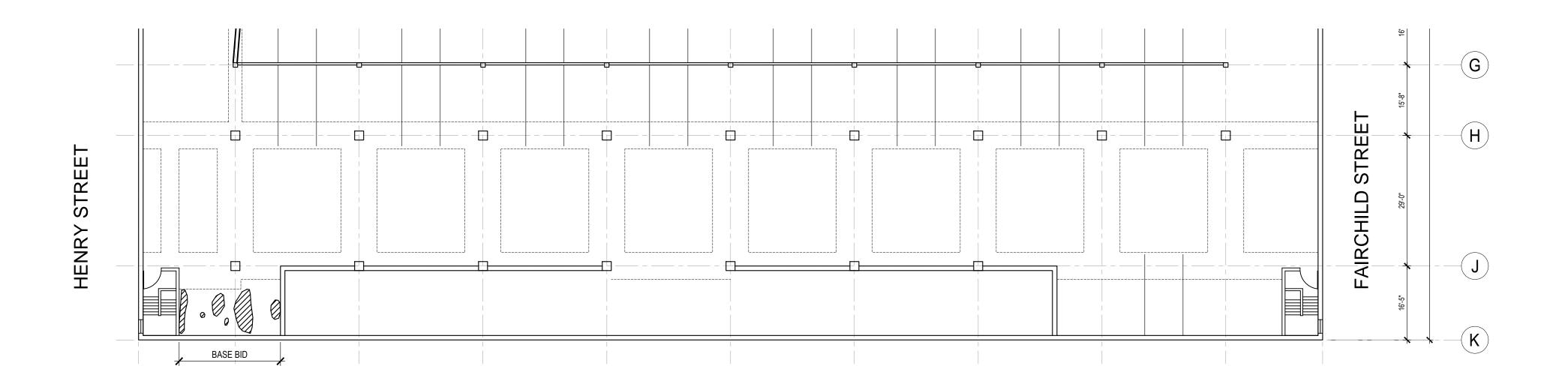
DANE COUNTY RFB NO.:

INFORMATION PERTAINING TO EXISTING CONDITIONS GIVEN ON THESE DRAWINGS REPRESENTS TO THE BEST OF OUR KNOWLEDGE THE ACTUAL EXISTING FIELD CONDITIONS. JSD PROFESSIONAL SERVICES, INC. MAKES NO WARRANTY AS TO THEIR ACCURACY. CONTRACTOR TO FIELD VERIFY EXISTING CONDITIONS IMPERATIVE TO THE NEW WORK. REPORT DISCREPANCIES BETWEEN DRAWINGS AND FIELD CONDITIONS TO THE ENGINEER FOR REVIEW. ANY WORK PERFORMED PRIOR TO RESOLUTION OF DISCREPANCIES BY THE ENGINEER IS SUBJECT TO REMOVAL AND REPLACEMENT AT NO ADDITIONAL COST TO THE CONTRACT. CONTRACTORS ARE RESPONSIBLE FOR THE MEANS, METHODS, TECHNIQUES, SEQUENCES, AND PROCEDURES OF CONSTRUCTION INCLUDING, BUT NOT LIMITED TO TEMPORARY SUPPORTS, SHORING, AND FORMING TO SUPPORT IMPOSED LOADS AND OTHER SIMILAR ITEMS. THE LOCATION OF DETERIORATED CONCRETE AND CRACKS SHOWN ARE FOR REFERENCE PURPOSES ONLY. DETERIORATED CONCRETE AREAS AND CRACKS TO BE REPAIRED WILL BE VERIFIED BY THE ENGINEER AT THE TIME OF CONSTRUCTION.



LEVEL 4 EXPRESS RAMP UNDERSIDE

1/16" = 1'-0" @ 22"x34" SHEET 1/32" = 1'-0" @ 11"x17" SHEET



LEVEL 4 & 5 UNDERSIDE PLAN REFERS TO STANDING ON LEVEL 3 & 4 AND LOOKING UP TO THE UNDERSIDE OF LEVEL 4 & 5, PER FLOOR DESIGNATION SIGNS ON WALLS. STRIPES AND RAMPS SHOWN ON PLAN ARE IN REFERENCE TO LEVEL 3 & 4 RESPECTIVELY.



LEVEL 5 EXPRESS RAMP UNDERSIDE

1/16" = 1'-0" @ 22"x34" SHEET 1/32" = 1'-0" @ 11"x17" SHEET



LEGEND

OVERHEAD CONCRETE REPLACEMENT AREA AT PREVIOUSLY KNOCKED DOWN AREAS, REFER TO SECTION 01 22 00 - UNIT PRICES



CREATE THE VISION TELL THE STORY

MADISON MILWAUKEE KENOSHA APPLETON WAUSAU

MADISON REGIONAL OFFICE

161 HORIZON DRIVE, SUITE 101

VERONA, WISCONSIN 53593

P. 608.848.5060

DANE COUNTY
PUBLIC WORKS

CLIENT ADDRESS:

1919 ALLIANT ENERGY CENT. WAY
MADISON, WI 53713

2018 RESTORATION
CAPITOL SQUARE
SOUTH PARKING RAMP

PROJECT LOCATION: 113 S. HENRY STREET MADISON, WI 53703

#	Date:	Description:
1 2 3	03-06-18	BID DOCUMENTS
3 4 5		
6 7		
9		
10 11 12		
1 <u>2</u> 13 14		
15		

SHEET TITLE:

EXPRESS RAMP

UNDERSIDE PLAN

S-

DANE COUNTY RFB NO.:

3

S-2 /

1/16" = 1'-0" @ 22"x34" SHEET 1/32" = 1'-0" @ 11"x17" SHEET



LEGEND

OVERHEAD CONCRETE DELAMINATION AREA, REFER TO SECTION 01 22 00 - UNIT PRICES

LEVEL 6 UNDERSIDE PLAN

Professional Services, Inc. Engineers · Surveyers · Planners CREATE THE VISION TELL THE STORY MADISON MILWAUKEE KENOSHA MAPPLETON MAUSAU MADISON REGIONAL OFFICE

161 HORIZON DRIVE, SUITE 101

VERONA, WISCONSIN 53593

P. 608.848.5060 DANE COUNTY **PUBLIC WORKS** CLIENT ADDRESS: 1919 ALLIANT ENERGY CENT. WAY MADISON, WI 53713 2018 RESTORATION CAPITOL SQUARE SOUTH PARKING RAMP PROJECT LOCATION: 113 S. HENRY STREET MADISON, WI 53703 03-06-18 BID DOCUMENTS Design/Drawn: LEVEL 6 UNDERSIDE

PLAN

SHEET NUMBER:

DANE COUNTY RFB NO.:

LEVEL 6 UNDERSIDE PLAN REFERS TO STANDING ON LEVEL 5 AND LOOKING UP TO THE UNDERSIDE OF LEVEL 6, PER FLOOR DESIGNATION SIGNS ON WALLS. STRIPES AND RAMPS SHOWN ON PLAN ARE IN REFERENCE TO LEVEL 5.

S-3 /

LEVEL 7 UNDERSIDE PLAN

1/16" = 1'-0" @ 22"x34" SHEET 1/32" = 1'-0" @ 11"x17" SHEET



LEGEND

- OVERHEAD CONCRETE DELAMINATION AREA, REFER TO SECTION 01 22 00 - UNIT PRICES
- ESTIMATED CONCRETE KNOCKDOWN AREA OVERHEAD, REFER TO SECTION 01 22 00 UNIT PRICES

Professional Services, Inc. Engineers • Surveyors • Planners

CREATE THE VISION TELL THE STORY

MADISON MILWAUKEE KENOSHA MAPPLETON MAUSAU

MADISON REGIONAL OFFICE

161 HORIZON DRIVE, SUITE 101

VERONA, WISCONSIN 53593

P. 608.848.5060

DANE COUNTY PUBLIC WORKS

1919 ALLIANT ENERGY CENT. WAY MADISON, WI 53713

2018 RESTORATION CAPITOL SQUARE SOUTH PARKING RAMP

PROJECT LOCATION: **113 S. HENRY STREET** MADISON, WI 53703

#	Date:	Description:	
1	03-06-18	BID DOCUMENTS	
2		-	
$\frac{2}{3}$	-		
5			
6			
7			
8			
9 10			
11			
12			
13			
14			
<u>15</u>			
Desi		PGB	
Approved:			JJE

LEVEL 7 UNDERSIDE PLAN

SHEET NUMBER:

DANE COUNTY RFB NO.:

PER FLOOR DESIGNATION SIGNS ON WALLS. STRIPES AND

LEVEL 7 UNDERSIDE PLAN REFERS TO STANDING ON

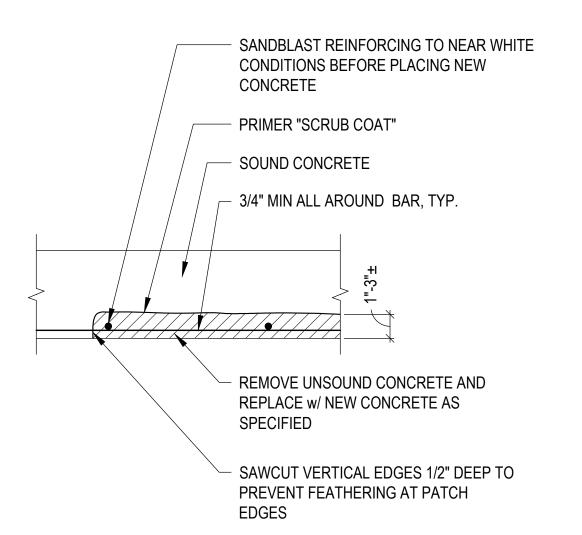
LEVEL 6 AND LOOKING UP TO THE UNDERSIDE OF LEVEL 7,

RAMPS SHOWN ON PLAN ARE IN REFERENCE TO LEVEL 6.

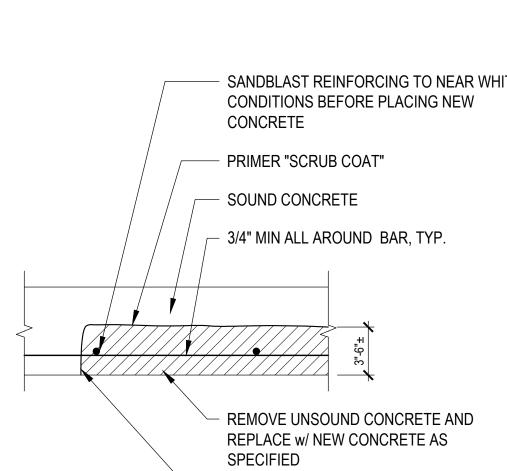
- SANDBLAST REINFORCING TO NEAR WHITE CONDITIONS BEFORE PLACING NEW CONCRETE PRIMER "SCRUB COAT" — SOUND CONCRETE _ 3/4" MIN ALL AROUND BAR, TYP. REMOVE UNSOUND CONCRETE AND REPLACE w/ NEW CONCRETE AS SPECIFIED SAWCUT VERTICAL EDGES 1/2" DEEP TO PREVENT FEATHERING AT PATCH

UNDERSIDE SLAB RESTORATION

1" = 1'-0" @ 22"x34" SHEET



UNDERSIDE SLAB RESTORATION 1" = 1'-0" @ 22"x34" SHEET



PROJECT LOCATION: 113 S. HENRY STREET MADISON, WI 53703 PLAN MODIFICATIONS: 03-06-18 BID DOCUMENTS

Professional Services, Inc.
Engineers • Surveyors • Planners

CREATE THE VISION TELL THE STORY

MADISON MILWAUKEE KENOSHA MAPPLETON WAUSAU

MADISON REGIONAL OFFICE

161 HORIZON DRIVE, SUITE 101

VERONA, WISCONSIN 53593

P. 608.848.5060

1919 ALLIANT ENERGY CENT. WAY

DANE COUNTY PUBLIC WORKS

CLIENT ADDRESS:

PROJECT:

2018 RESTORATION

SOUTH PARKING RAMP

CAPITOL SQUARE

MADISON, WI 53713

Design/Drawn: Approved:

RESTORATION DETAILS

SHEET NUMBER:

DANE COUNTY RFB NO.:

ROUT AND SEAL DETAIL

ROUT TO CONFIGURATION SHOWN

- NEW PRIMER AND SEALANT

- SOUND CONCRETE