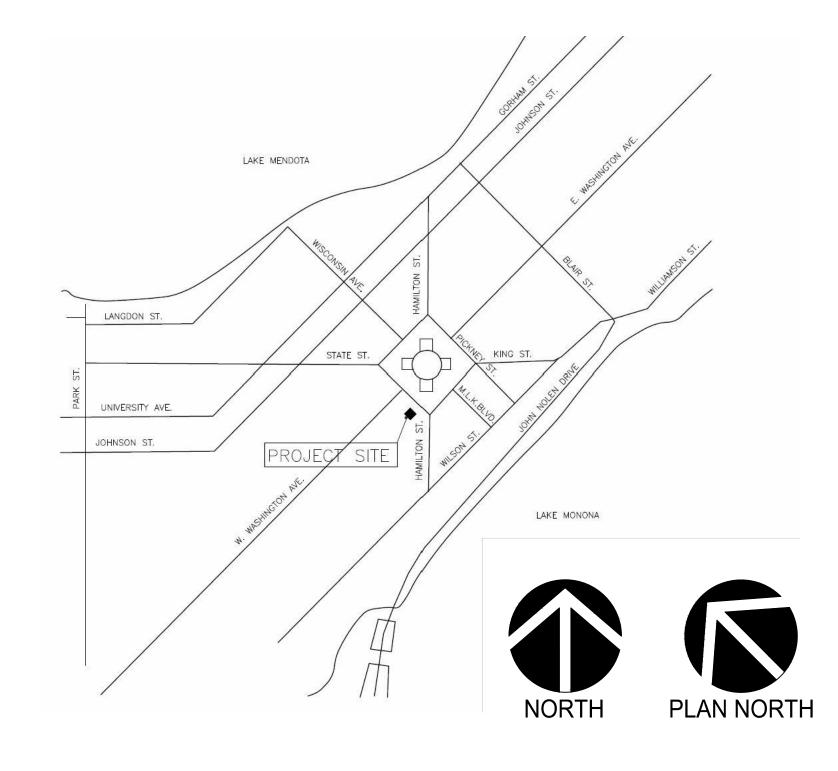
113 S. HENRY STREET MADISON, WI 53703

DANE COUNTY RFB # 316005 APRIL 12, 2016

PROJECT LOCATION





SP Professional Services, Inc.
• Engineers • Surveyors • Planners

"BUILDING RELATIONSHIPS WITH A COMMITMENT TO CLIENT SATISFACTION HROUGH TRUST, OUALITY AND EXPERIENCE

- CIVIL ENGINEERIN
- CONSTRUCTION SERVI
- WATER RESOURCES
- PLANNING & DEVELOPM
- TRANSPORTATION ENGINEE
- STRUCTURAL ENGINEERING
 I ANDSCAPE ARCHITECTURE

MADISON REGIONAL OFFI 161 HORIZON DRIVE, SUITE 10 VERONA, WISCONSIN 53593

608.848.5060 PHONE 608.848.2255

MADISON MILWAUKEE

KENOSHA APPLETON

www.jsdinc.com

SERVICES PROVIDED TO:

DANE COUNTY PUBLIC WORKS

The state of the s

316005

04/12/201

1919 ALLIANT ENERGY CENT. WAY MADISON, WI 53713

ROJECT:

2016 RESTORATION
CAPITOL SQUARE
SOUTH
PARKING RAMP

PROJECT LOCATION: 113 S. HENRY STREET MADISON, WI 53703

RFB #:

DRAWING INDEX

TITLE SHEET

LEVEL 2 UNDERSIDE PLAN

LEVEL 3 UNDERSIDE PLAN

LEVEL 4 UNDERSIDE PLAN

LEVEL 5 UNDERSIDE PLAN

LEVEL 6 UNDERSIDE PLAN

LEVEL 7 UNDERSIDE PLAN

LEVEL 7 TOPSIDE PLAN AND DETAILS

SEAL/SIGNATURE:

ALTHOUGH EVERY EFFORT HAS BEEN MADE IN PREPARING THESE PLANS AND CHECKING THEM FOR ACCURACY, THE CONTRACTOR AND SUBCONTRACTORS MUST CHECK ALL DETAIL AND DIMENSIONS OF THEIR TRADE AND BE RESPONSIBLE FOR THE SAME.

 DESIGN:
 PGB
 03/29/2016

 DRAWN:
 PGB

 APPROVED:
 JJE

PLAN MODIFICATIONS:
ISSUED FOR CONSTRUCTION



Milwaukee Area (414) 259-1181
Hearing Impaired TDD (800) 542-2289
www.DiggersHotline.com

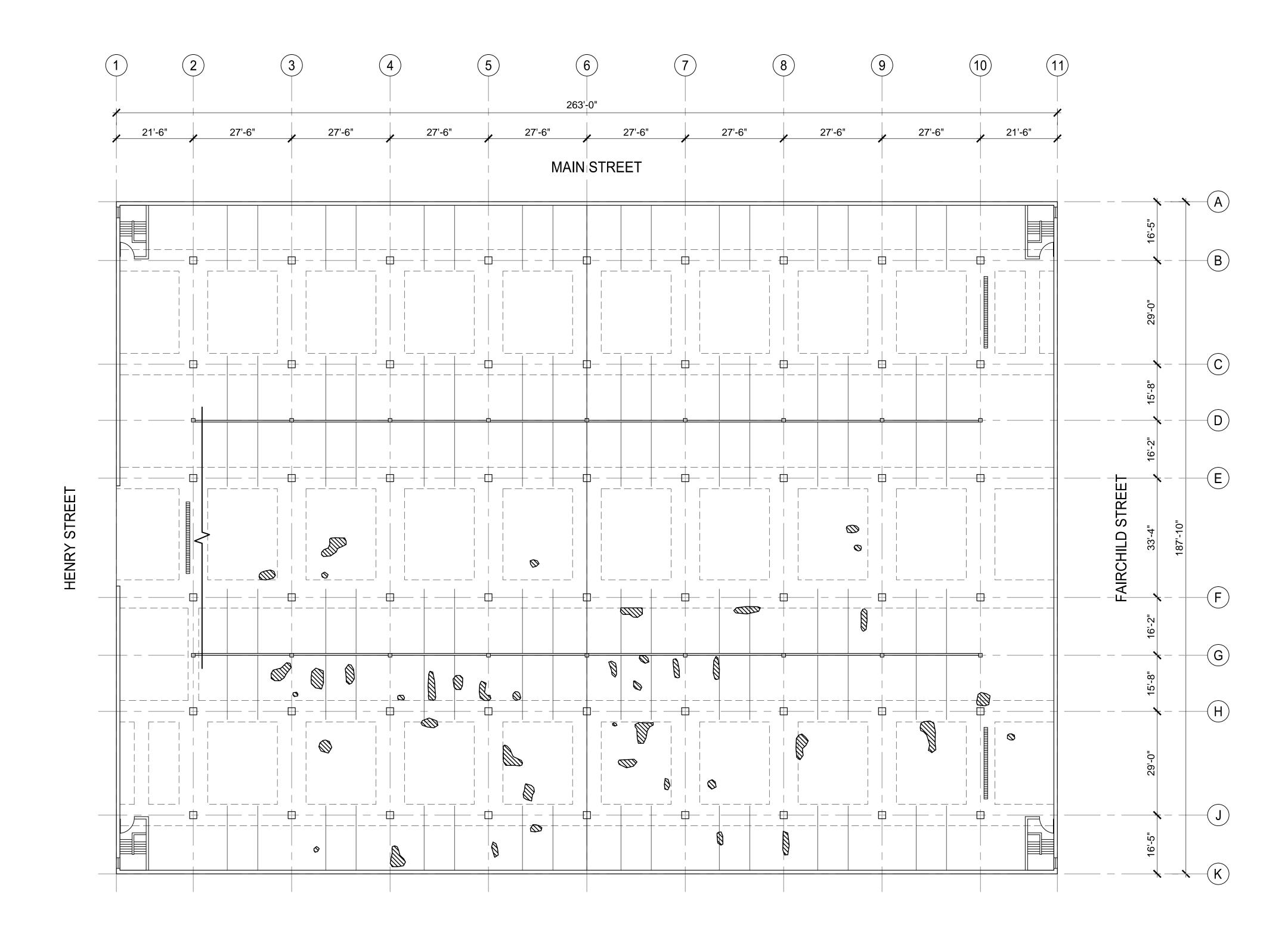
SHEET TITLE:

TITLE SHEET

SHEET NUMBER

T-1

INFORMATION PERTAINING TO EXISTING CONDITIONS GIVEN ON THESE DRAWINGS REPRESENTS TO THE BEST OF OUR KNOWLEDGE THE ACTUAL EXISTING FIELD CONDITIONS. JSD PROFESSIONAL SERVICES, INC. MAKES NO WARRANTY AS TO THEIR ACCURACY. CONTRACTOR TO FIELD VERIFY EXISTING CONDITIONS IMPERATIVE TO THE NEW WORK. REPORT DISCREPANCIES BETWEEN DRAWINGS AND FIELD CONDITIONS TO THE ENGINEER FOR REVIEW. ANY WORK PERFORMED PRIOR TO RESOLUTION OF DISCREPANCIES BY THE ENGINEER IS SUBJECT TO REMOVAL AND REPLACEMENT AT NO ADDITIONAL COST TO THE CONTRACT. CONTRACTORS ARE RESPONSIBLE FOR THE MEANS, METHODS, TECHNIQUES, SEQUENCES, AND PROCEDURES OF CONSTRUCTION INCLUDING, BUT NOT LIMITED TO TEMPORARY SUPPORTS, SHORING, AND FORMING TO SUPPORT IMPOSED LOADS AND OTHER SIMILAR ITEMS. THE LOCATION OF DETERIORATED CONCRETE AND CRACKS SHOWN ARE FOR REFERENCE PURPOSES ONLY. DETERIORATED CONCRETE AREAS AND CRACKS TO BE REPAIRED WILL BE VERIFIED BY THE ENGINEER AT THE TIME OF CONSTRUCTION.



LEVEL 2 UNDERSIDE PLAN

1/16" = 1'-0" @ 22"x34" SHEET 1/32" = 1'-0" @ 11"x17" SHEET



LEGEND

UNDERSIDE CONCRETE DELAMINATION AREA, REFER TO SECTION 01 15 10 - UNIT PRICES

ISD Professional Services, Inc • Engineers • Surveyers • Planners

"BUILDING RELATIONSHIPS WITH A COMMITMENT TO CLIENT SATISFACTION THROUGH TRUST, QUALITY AND EXPERIENCE

- CIVIL ENGINEERING
- SURVEYING & MAPPING • CONSTRUCTION SERVICES
- WATER RESOURCES
- PLANNING & DEVELOPMENT
- TRANSPORTATION ENGINEERING
- STRUCTURAL ENGINEERING LANDSCAPE ARCHITECTURE

MADISON REGIONAL OFFICE 161 HORIZON DRIVE, SUITE 101

VERONA, WISCONSIN 53593 608.848.5060 PHONE 608.848.2255 FAX

MADISON MILWAUKEE KENOSHA APPLETON

—— www.jsdinc.com **—** SERVICES PROVIDED TO:

DANE PUBLIC



316005

DATE:

04/12/2016

1919 ALLIANT ENERGY CENT. WAY MADISON, WI 53713

2016 RESTORATION CAPITOL SQUARE SOUTH PARKING RAMP

PROJECT LOCATION: 113 S. HENRY STREET MADISON, WI 53703

SEAL/SIGNATURE:

ALTHOUGH EVERY EFFORT HAS BEEN MADE IN PREPARING THESE PLANS AND CHECKING THEM FOR ACCURACY, THE CONTRACTOR AND SUBCONTRACTORS MUST CHECK ALL DETAIL AND DIMENSIONS OF THEIR TRADE AND BE RESPONSIBLE FOR THE SAME.

DRAWN: PGB APPROVED: JJE

PLAN MODIFICATIONS: ISSUED FOR CONSTRUCTION



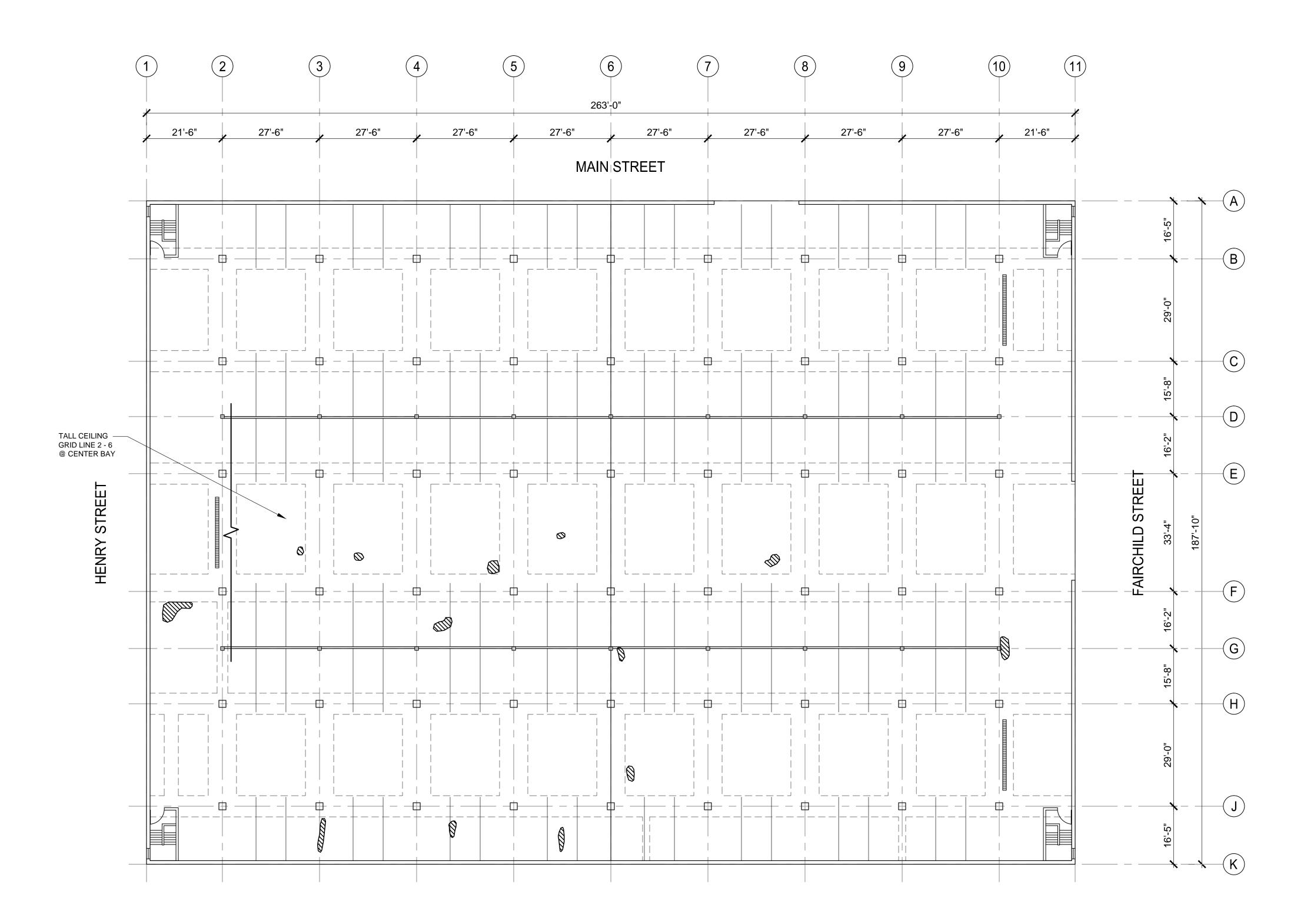
Toll Free (800) 242-8511 Milwaukee Area (414) 259-1181 Hearing Impaired TDD (800) 542-2289

www.DiggersHotline.com

SHEET TITLE:

LEVEL 2 UNDERSIDE PLAN

LEVEL 2 UNDERSIDE PLAN REFERS TO STANDING ON LEVEL 1 AND LOOKING UP TO THE UNDERSIDE OF LEVEL 2, PER FLOOR DESIGNATION SIGNS ON WALLS. STRIPES AND RAMPS SHOWN ON PLAN ARE IN REFERENCE TO LEVEL 1.



LEVEL 3 UNDERSIDE PLAN

1/16" = 1'-0" @ 22"x34" SHEET 1/32" = 1'-0" @ 11"x17" SHEET



LEGEND

UNDERSIDE CONCRETE DELAMINATION AREA, REFER TO SECTION 01 15 10 - UNIT PRICES

JSD Professional Services, Inc • Engineers • Surveyers • Planners

"BUILDING RELATIONSHIPS WITH A COMMITMENT TO CLIENT SATISFACTION THROUGH TRUST, QUALITY AND EXPERIENCE"

- CIVIL ENGINEERING
- SURVEYING & MAPPING • CONSTRUCTION SERVICES
- WATER RESOURCES
- PLANNING & DEVELOPMENT
- TRANSPORTATION ENGINEERING • STRUCTURAL ENGINEERING
- LANDSCAPE ARCHITECTURE MADISON REGIONAL OFFICE

161 HORIZON DRIVE, SUITE 101 VERONA, WISCONSIN 53593 608.848.5060 PHONE 608.848.2255 FAX

> MADISON MILWAUKEE KENOSHA APPLETON

SERVICES PROVIDED TO:



1919 ALLIANT ENERGY CENT. WAY MADISON, WI 53713

PROJECT:

2016 RESTORATION CAPITOL SQUARE SOUTH PARKING RAMP

316005

PROJECT LOCATION: 113 S. HENRY STREET MADISON, WI 53703

SEAL/SIGNATURE:

ALTHOUGH EVERY EFFORT HAS BEEN MADE IN PREPARING THESE PLANS AND CHECKING THEM FOR ACCURACY, THE CONTRACTOR AND SUBCONTRACTORS MUST CHECK ALL DETAIL AND DIMENSIONS OF THEIR TRADE AND BE RESPONSIBLE FOR THE SAME.

DRAWN: PGB APPROVED: JJE PLAN MODIFICATIONS: DATE: ISSUED FOR CONSTRUCTION 04/12/2016

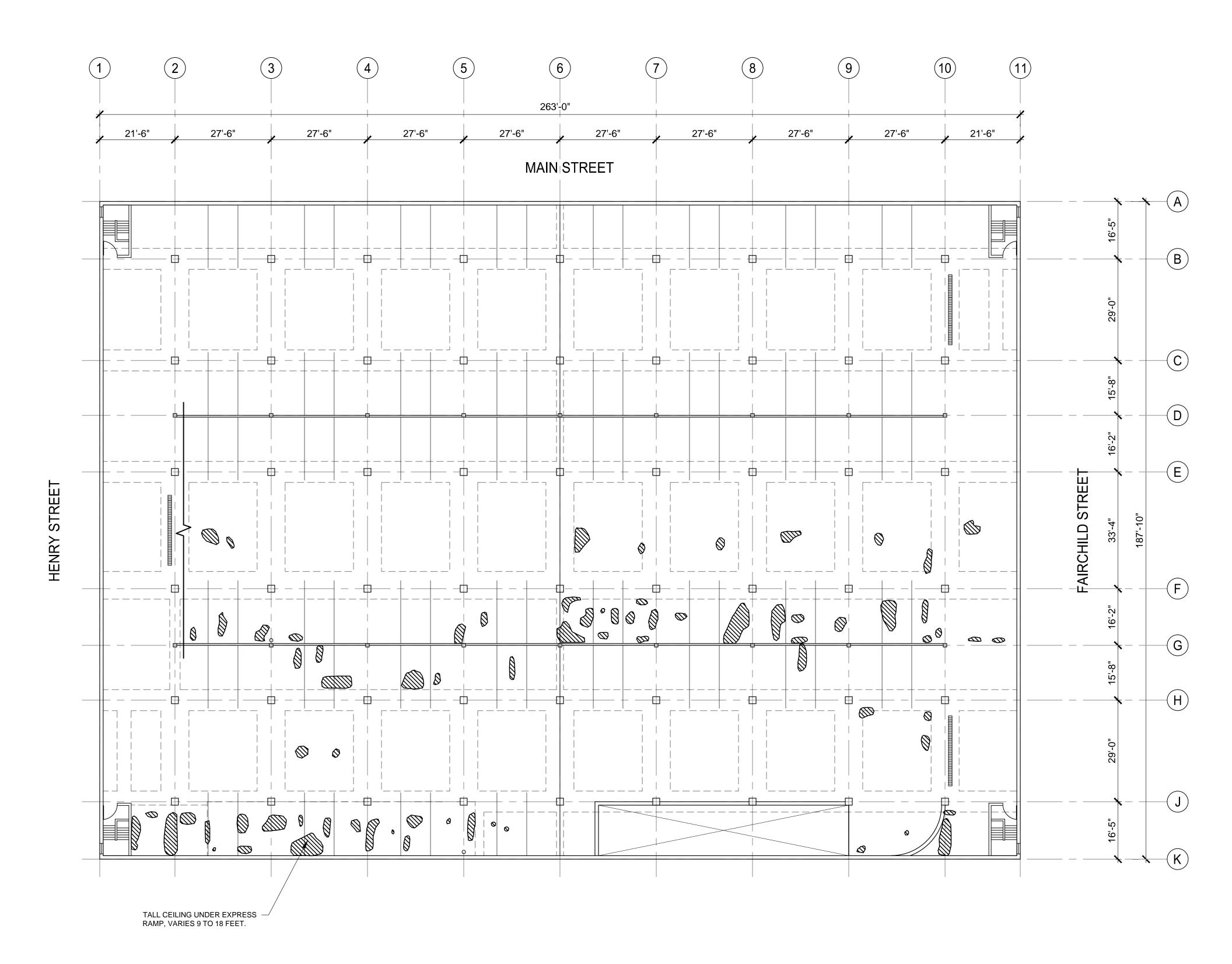


Toll Free (800) 242-8511 Milwaukee Area (414) 259-1181 Hearing Impaired TDD (800) 542-2289 www.DiggersHotline.com

SHEET TITLE:

LEVEL 3 UNDERSIDE PLAN

LEVEL 3 UNDERSIDE PLAN REFERS TO STANDING ON LEVEL 2 AND LOOKING UP TO THE UNDERSIDE OF LEVEL 3, PER FLOOR DESIGNATION SIGNS ON WALLS. STRIPES AND RAMPS SHOWN ON PLAN ARE IN REFERENCE TO LEVEL 2.



LEVEL 4 UNDERSIDE PLAN

1/16" = 1'-0" @ 22"x34" SHEET 1/32" = 1'-0" @ 11"x17" SHEET



LEGEND

UNDERSIDE CONCRETE DELAMINATION AREA, REFER TO SECTION 01 15 10 - UNIT PRICES



"BUILDING RELATIONSHIPS WITH A COMMITMENT TO CLIENT SATISFACTION THROUGH TRUST, QUALITY AND EXPERIENCE"

- CIVIL ENGINEERING
- SURVEYING & MAPPING • CONSTRUCTION SERVICES
- WATER RESOURCES
- PLANNING & DEVELOPMENT
- TRANSPORTATION ENGINEERING
- STRUCTURAL ENGINEERING LANDSCAPE ARCHITECTURE
- MADISON REGIONAL OFFICE

161 HORIZON DRIVE, SUITE 101 VERONA, WISCONSIN 53593 608.848.5060 PHONE 608.848.2255 FAX

> MADISON MILWAUKEE KENOSHA APPLETON

—— www.jsdinc.com **—**

SERVICES PROVIDED TO: DANE

PUBLIC



316005

1919 ALLIANT ENERGY CENT. WAY MADISON, WI 53713

PROJECT:

2016 RESTORATION CAPITOL SQUARE SOUTH PARKING RAMP

PROJECT LOCATION: 113 S. HENRY STREET MADISON, WI 53703

SEAL/SIGNATURE:

ALTHOUGH EVERY EFFORT HAS BEEN MADE IN PREPARING THESE PLANS AND CHECKING THEM FOR ACCURACY, THE CONTRACTOR AND SUBCONTRACTORS MUST CHECK ALL DETAIL AND DIMENSIONS OF THEIR TRADE AND BE RESPONSIBLE FOR THE SAME.

DRAWN: PGB APPROVED: JJE PLAN MODIFICATIONS: DATE: ISSUED FOR CONSTRUCTION 04/12/2016

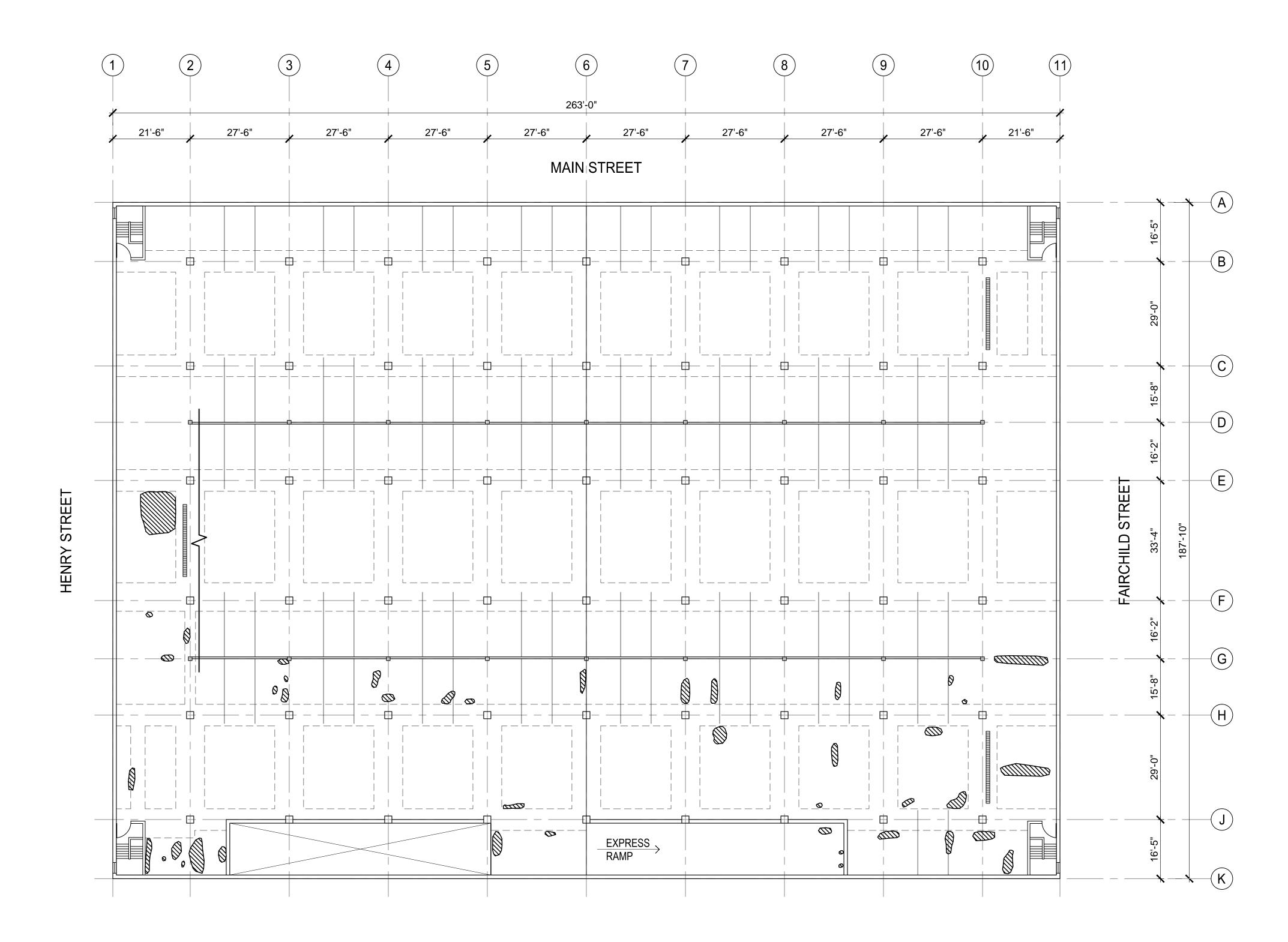


Toll Free (800) 242-8511 Milwaukee Area (414) 259-1181 Hearing Impaired TDD (800) 542-2289 www.DiggersHotline.com

SHEET TITLE:

LEVEL 4 UNDERSIDE PLAN

LEVEL 4 UNDERSIDE PLAN REFERS TO STANDING ON LEVEL 3 AND LOOKING UP TO THE UNDERSIDE OF LEVEL 4, PER FLOOR DESIGNATION SIGNS ON WALLS. STRIPES AND RAMPS SHOWN ON PLAN ARE IN REFERENCE TO LEVEL 3.



LEVEL 5 UNDERSIDE PLAN

1/16" = 1'-0" @ 22"x34" SHEET 1/32" = 1'-0" @ 11"x17" SHEET



LEGEND

UNDERSIDE CONCRETE DELAMINATION AREA, REFER TO SECTION 01 15 10 - UNIT PRICES

JSD Professional Services, Inc • Engineers • Surveyers • Planners

"BUILDING RELATIONSHIPS WITH A COMMITMENT TO CLIENT SATISFACTION THROUGH TRUST, QUALITY AND EXPERIENCE"

- CIVIL ENGINEERING
- SURVEYING & MAPPING • CONSTRUCTION SERVICES
- WATER RESOURCES
- PLANNING & DEVELOPMENT
- TRANSPORTATION ENGINEERING
- STRUCTURAL ENGINEERING LANDSCAPE ARCHITECTURE
- MADISON REGIONAL OFFICE

161 HORIZON DRIVE, SUITE 101 VERONA, WISCONSIN 53593 608.848.5060 PHONE 608.848.2255 FAX

> MADISON MILWAUKEE KENOSHA APPLETON

SERVICES PROVIDED TO: DANE



316005

1919 ALLIANT ENERGY CENT. WAY MADISON, WI 53713

PROJECT:

PUBLIC

2016 RESTORATION CAPITOL SQUARE SOUTH PARKING RAMP

PROJECT LOCATION: 113 S. HENRY STREET MADISON, WI 53703

SEAL/SIGNATURE:

ALTHOUGH EVERY EFFORT HAS BEEN MADE IN PREPARING THESE PLANS AND CHECKING THEM FOR ACCURACY, THE CONTRACTOR AND SUBCONTRACTORS MUST CHECK ALL DETAIL AND DIMENSIONS OF THEIR TRADE AND BE RESPONSIBLE FOR THE SAME.

DRAWN: PGB APPROVED: JJE PLAN MODIFICATIONS: DATE: ISSUED FOR CONSTRUCTION 04/12/2016

Toll Free (800) 242-8511 Milwaukee Area (414) 259-1181 Hearing Impaired TDD (800) 542-2289

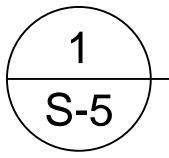
www.DiggersHotline.com

SHEET TITLE:

LEVEL 5 UNDERSIDE PLAN

SHEET NUMBER:

LEVEL 5 UNDERSIDE PLAN REFERS TO STANDING ON LEVEL 4 AND LOOKING UP TO THE UNDERSIDE OF LEVEL 5, PER FLOOR DESIGNATION SIGNS ON WALLS. STRIPES AND RAMPS SHOWN ON PLAN ARE IN REFERENCE TO LEVEL 4.



LEVEL 6 UNDERSIDE PLAN

1/16" = 1'-0" @ 22"x34" SHEET 1/32" = 1'-0" @ 11"x17" SHEET



LEGEND

UNDERSIDE CONCRETE DELAMINATION AREA, REFER TO SECTION 01 15 10 - UNIT PRICES



"BUILDING RELATIONSHIPS WITH A COMMITMENT TO CLIENT SATISFACTION THROUGH TRUST, QUALITY AND EXPERIENCE"

- CIVIL ENGINEERING
- SURVEYING & MAPPING • CONSTRUCTION SERVICES
- WATER RESOURCES
- PLANNING & DEVELOPMENT
- TRANSPORTATION ENGINEERING
- STRUCTURAL ENGINEERING LANDSCAPE ARCHITECTURE

MADISON REGIONAL OFFICE

161 HORIZON DRIVE, SUITE 101 VERONA, WISCONSIN 53593 608.848.5060 PHONE 608.848.2255 FAX

> MADISON MILWAUKEE KENOSHA APPLETON

—— www.jsdinc.com **—**

SERVICES PROVIDED TO: DANE



316005

04/12/2016

1919 ALLIANT ENERGY CENT. WAY MADISON, WI 53713

PROJECT:

2016 RESTORATION CAPITOL SQUARE SOUTH PARKING RAMP

PROJECT LOCATION: 113 S. HENRY STREET MADISON, WI 53703

SEAL/SIGNATURE:

ALTHOUGH EVERY EFFORT HAS BEEN MADE IN PREPARING THESE PLANS AND CHECKING THEM FOR ACCURACY, THE CONTRACTOR AND SUBCONTRACTORS MUST CHECK ALL DETAIL AND DIMENSIONS OF THEIR TRADE

AND BE RESPONSIBLE FOR THE SAME.

DRAWN: PGB APPROVED: JJE PLAN MODIFICATIONS: DATE:


ISSUED FOR CONSTRUCTION

Toll Free (800) 242-8511 Milwaukee Area (414) 259-1181 Hearing Impaired TDD (800) 542-2289 www.DiggersHotline.com

SHEET TITLE:

LEVEL 6 UNDERSIDE PLAN

LEVEL 6 UNDERSIDE PLAN REFERS TO STANDING ON LEVEL 5 AND LOOKING UP TO THE UNDERSIDE OF LEVEL 6, PER FLOOR DESIGNATION SIGNS ON WALLS. STRIPES AND RAMPS SHOWN ON PLAN ARE IN REFERENCE TO LEVEL 5.



LEVEL 7 UNDERSIDE PLAN

1/16" = 1'-0" @ 22"x34" SHEET 1/32" = 1'-0" @ 11"x17" SHEET



LEGEND

UNDERSIDE CONCRETE DELAMINATION AREA, REFER TO SECTION 01 15 10 - UNIT PRICES

ISD Professional Services, Inc • Engineers • Surveyers • Planners

"BUILDING RELATIONSHIPS WITH A COMMITMENT TO CLIENT SATISFACTION THROUGH TRUST, QUALITY AND EXPERIENCE"

- CIVIL ENGINEERING
- SURVEYING & MAPPING • CONSTRUCTION SERVICES
- WATER RESOURCES
- PLANNING & DEVELOPMENT
- TRANSPORTATION ENGINEERING
- STRUCTURAL ENGINEERING LANDSCAPE ARCHITECTURE
- MADISON REGIONAL OFFICE

161 HORIZON DRIVE, SUITE 101 VERONA, WISCONSIN 53593 608.848.5060 PHONE 608.848.2255 FAX

> MADISON MILWAUKEE KENOSHA APPLETON

—— www.jsdinc.com **—**

DANE **PUBLIC**



316005

04/12/2016

1919 ALLIANT ENERGY CENT. WAY MADISON, WI 53713

PROJECT:

2016 RESTORATION CAPITOL SQUARE SOUTH PARKING RAMP

PROJECT LOCATION: 113 S. HENRY STREET MADISON, WI 53703

SEAL/SIGNATURE:

ALTHOUGH EVERY EFFORT HAS BEEN MADE IN PREPARING THESE PLANS AND CHECKING THEM FOR ACCURACY, THE CONTRACTOR AND SUBCONTRACTORS MUST CHECK ALL DETAIL AND DIMENSIONS OF THEIR TRADE AND BE RESPONSIBLE FOR THE SAME.

DRAWN: PGB APPROVED: JJE PLAN MODIFICATIONS: DATE:

ISSUED FOR CONSTRUCTION

Toll Free (800) 242-8511 Milwaukee Area (414) 259-1181 Hearing Impaired TDD (800) 542-2289 www.DiggersHotline.com

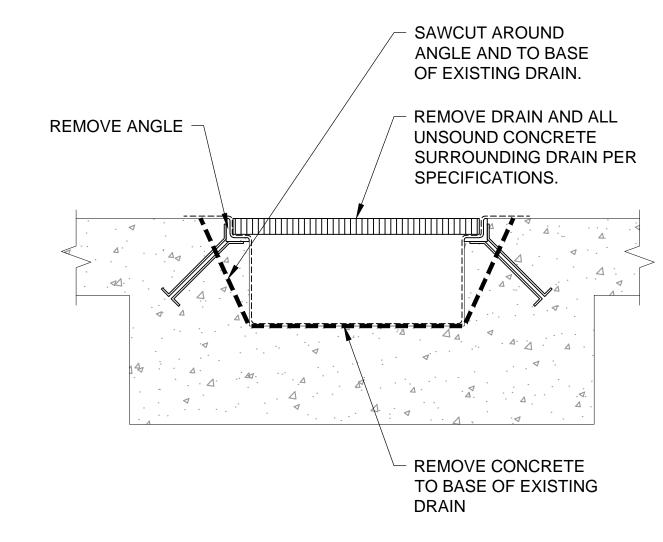
SHEET TITLE:

LEVEL 7 UNDERSIDE PLAN

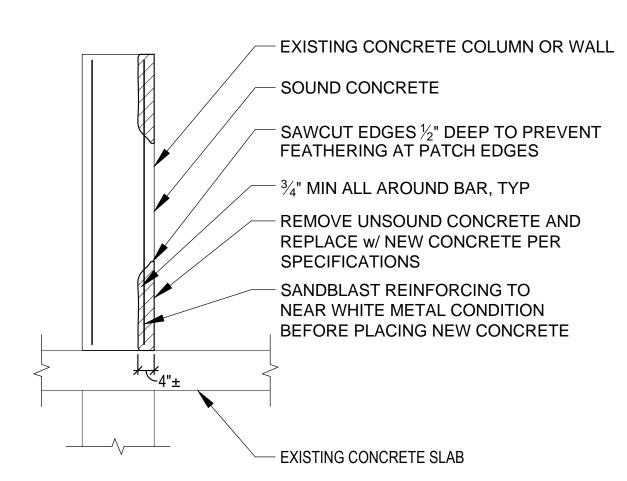
SHEET NUMBER:

LEVEL 7 UNDERSIDE PLAN REFERS TO STANDING ON LEVEL 6 AND LOOKING UP TO THE UNDERSIDE OF LEVEL 7, PER FLOOR DESIGNATION SIGNS ON WALLS. STRIPES AND RAMPS SHOWN ON PLAN ARE IN REFERENCE TO LEVEL 6.

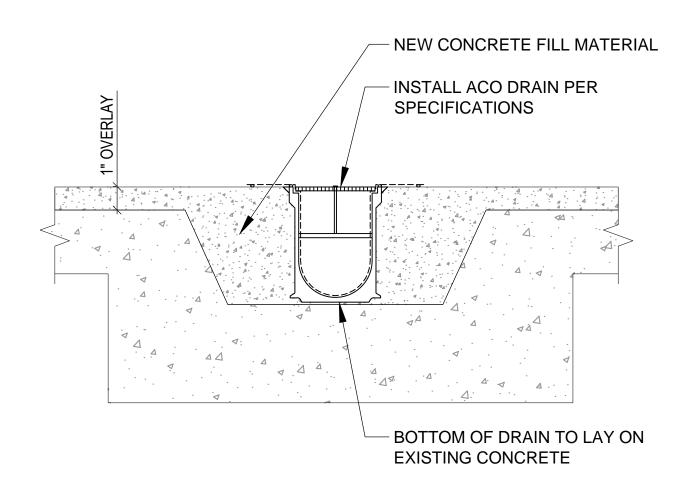




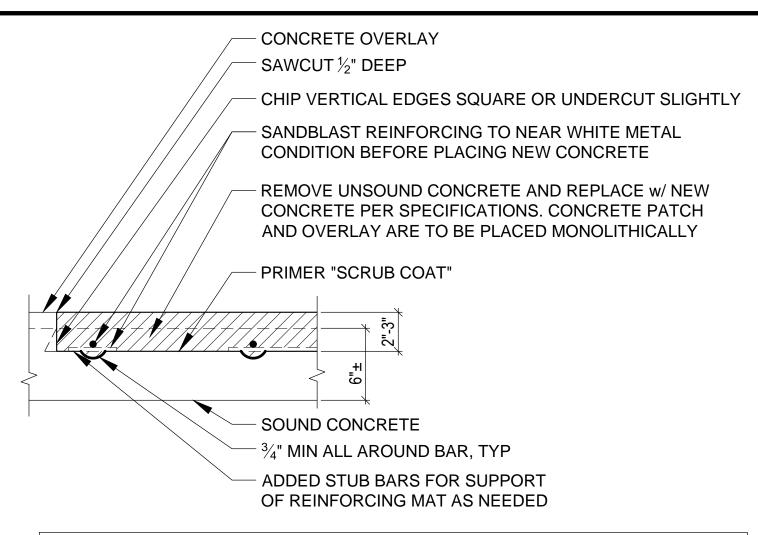
TRENCH DRAIN REMOVAL



CONCRETE REPAIR AT VERTICAL SURFACES 1" = 1'-0"

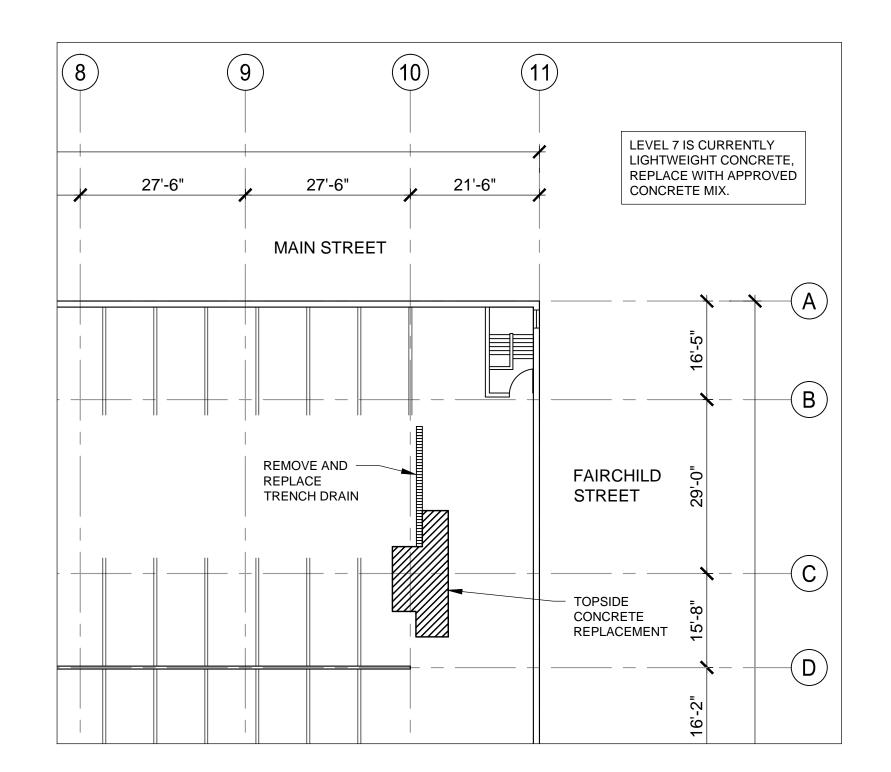


TRENCH DRAIN INSTALLATION



NOTE: REMOVAL OF CONCRETE BELOW SUPPORT BARS IS REQUIRED BY SPECIFICATION. NO ADDITIONAL PAYMENT FOR DEEPER REMOVAL IN THESE AREAS

TOPSIDE SLAB RESTORATION - LEVEL 7 S-7



LEVEL 7 TOPSIDE PLAN

1/16" = 1'-0" @ 22"x34" SHEET 1/32" = 1'-0" @ 11"x17" SHEET





"BUILDING RELATIONSHIPS WITH A COMMITMENT TO CLIENT SATISFACTION THROUGH TRUST, QUALITY AND EXPERIENCE"

- CIVIL ENGINEERING
- SURVEYING & MAPPING • CONSTRUCTION SERVICES
- WATER RESOURCES
- PLANNING & DEVELOPMENT
- TRANSPORTATION ENGINEERING
- STRUCTURAL ENGINEERING LANDSCAPE ARCHITECTURE

MADISON REGIONAL OFFICE 161 HORIZON DRIVE, SUITE 101 VERONA, WISCONSIN 53593

MADISON MILWAUKEE KENOSHA APPLETON

608.848.5060 PHONE 608.848.2255 FAX

DANE COUNTY **PUBLIC**



316005

1919 ALLIANT ENERGY CENT. WAY MADISON, WI 53713

PROJECT:

2016 RESTORATION CAPITOL SQUARE SOUTH PARKING RAMP

PROJECT LOCATION: 113 S. HENRY STREET MADISON, WI 53703

SEAL/SIGNATURE:

ALTHOUGH EVERY EFFORT HAS BEEN MADE IN PREPARING THESE PLANS AND CHECKING THEM FOR ACCURACY, THE CONTRACTOR AND SUBCONTRACTORS MUST CHECK ALL DETAIL AND DIMENSIONS OF THEIR TRADE AND BE RESPONSIBLE FOR THE SAME.

03/29/2016 DRAWN: PGB APPROVED: JJE PLAN MODIFICATIONS: DATE: ISSUED FOR CONSTRUCTION 04/12/2016



Toll Free (800) 242-8511 Milwaukee Area (414) 259-1181 Hearing Impaired TDD (800) 542-2289 www.DiggersHotline.com

SHEET TITLE:

LEVEL 7 TOPSIDE PLAN AND DETAILS

SHEET NUMBER: